



# **West Virginia Broadband Mapping Program**

**Region 1 - Total Number of Providers** 

Data as of 9/30/2011

#### Publications Policy:

This publication represents interpretations of best available data made by professional geographers. As in all research work, professional interpretations may vary, and can change with advancements in both technology and data quality. This publication is offered as a service of the State of West Virginia; proper use of the information herein is the sole responsibility of the user.

Permission to reproduce this publication is granted if acknowledgement is given to the West Virginia Geological and Economic Survey.

Map Date: January 6, 2012 Projection: Transverse Mercator Horizontal Datum: NAD 83 Coordinate System: UTMz17n 8.5" x 11" display: 1:800,000

## Legend





2 Providers



3 Providers



4 Providers



5 or More Providers



Commerce Planning & **Development Regions** 



State Boundary



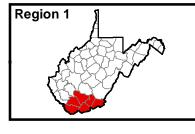
Counties

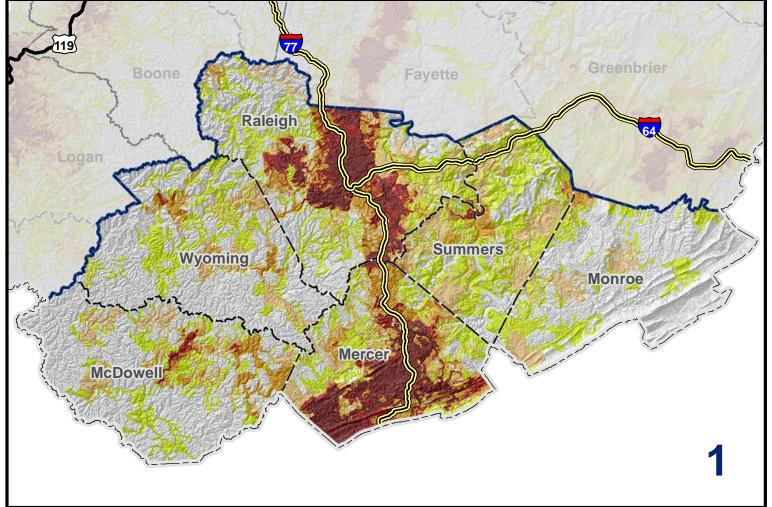


Interstates

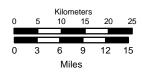
**US Highways** 

West Virginia Geological and Economic Survey Mont Chateau Research Center 1 Mont Chateau Road Morgantown, WV 26508-8079 Phone: (304) 594-2331 www.wvgs.wvnet.edu









### www.wvbroadbandmap.org









