



West Virginia Broadband Mapping Program

Region 3 - Technology: Fixed Wireless

Data as of 9/30/2011

Kanawha

Publications Policy:

As in all research work, professional interpretations is offered as a service of the State of West Virginia; responsibility of the user.

if acknowledgement is given to the West Virginia Geological and Economic Survey.

Map Date: January 9, 2012 Projection: Transverse Mercator Coordinate System: UTMz17n 8.5" x 11" display: 1:750,000











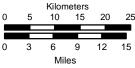
Charleston



West Virginia Geological and Economic Survey Mont Chateau Research Center 1 Mont Chateau Road Morgantown, WV 26508-8079 Phone: (304) 594-2331 www.wvgs.wvnet.edu

Mingo

Wayne



Logan

Putnam



Boone



Raleigh





Fayette

Nicholas

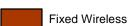


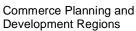
This publication represents interpretations of best available data made by professional geographers. may vary, and can change with advancements in both technology and data quality. This publication proper use of the information herein is the sole

Permission to reproduce this publication is granted

Horizontal Datum: NAD 83 Map scale for full

Legend













Lincoln

www.wvbroadbandmap.org

Clay