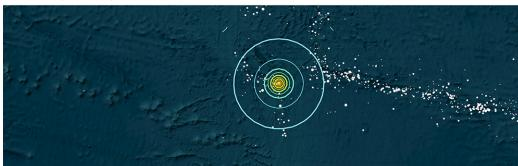
6.3 Mag. Quake, East Pacific Rise, Pacific Ocean - 2/22/2024

M 6.3 – southern East Pacific Rise

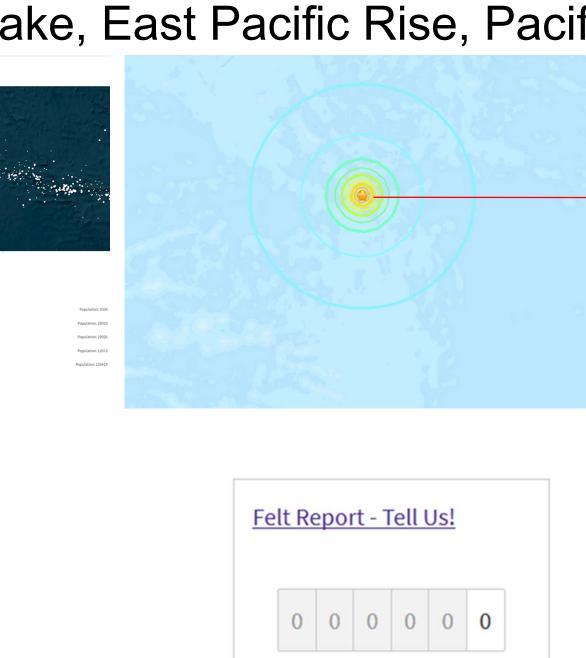


Administrative Region

Data not available.	
Nearby Places	
Hanga Roa, Valgarnisa, Chile 805.2 km (556.3 mi) N	Population: 3304
Ancud, Los Lagos Region, Chile 3240.2 km (2013.4 mi) (St.	Population: 28020
Castro, Los Lagos Region, Chile 3245.2 km (2016.4 mi) ESE	Population: 29926
Chonchi, Los Lagos Region, Chile 3245,6 km (2016,7 m) ESE	Population: 12572
Valdivia, Los Ríos Region, Chile 3230:9 km (2044-9 mi) ESE	Population: 133419
Distance and direction from opicenter to non-by place. Nearly place information was automatically generated from <u>Gostlames</u> . The list includes populated places, not necessarily cities. If this information is inaccurate, please consider <u>yodation the Gostlames database</u> .	

Tectonic Summar

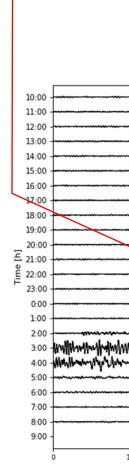
Data not available.



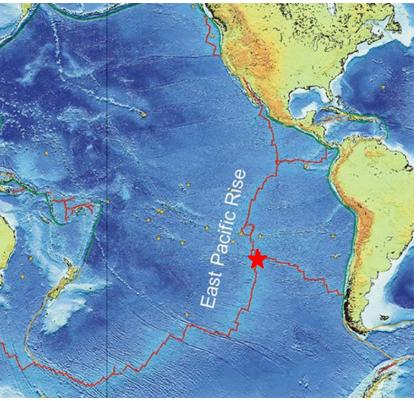
Responses

Contribute to citizen science. Please <u>tell us</u> about your experience.

Citizen Scientist Contributions



Large (6.2 Mag.), shallow (2 Km) offshore quake. Felt by no one.



US MCWV 00 LHZ Starts: 2024/02/22 10:00 UTC

